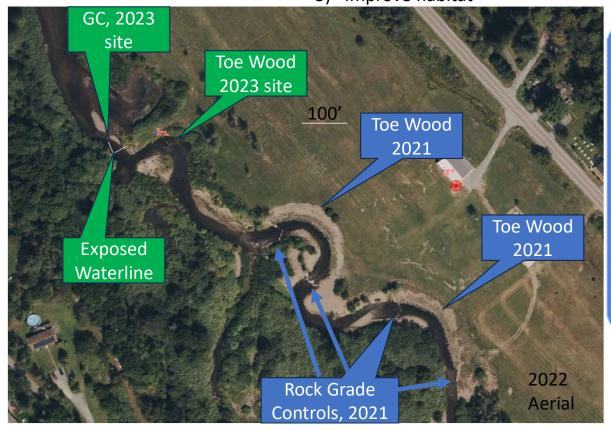

Little Beaver Kill Water Line Stabilization Project:

Goals:

- 1) Protect line (years of instability)
 - a. Overly narrow channel cause scour.
 - b. Exposed waterline was vulnerable to damage.
- 2) Continue previous stabilization efforts
 - a. Prevent upstream bank from exposing more line.
- 3) Improve habitat





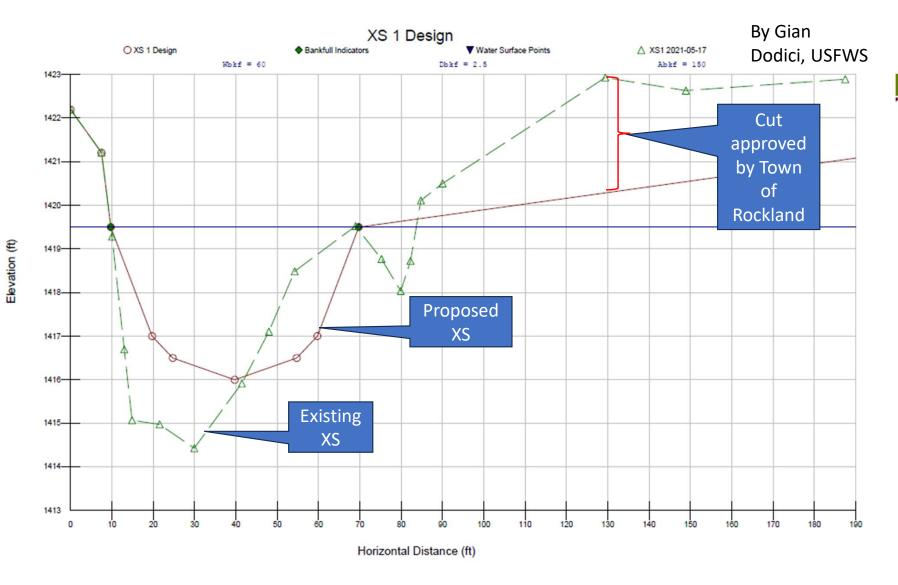


Old Route 17, Livingston Manor, Town of Rockland, Sullivan County, NY 42.892776/-74.820450





REVISED PLAN After deep muck discovered in former quarry.





Channel was overly narrow which caused the incision and exposed the line.







Erosion beneath knotweed on upstream bank












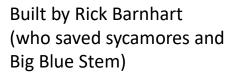


Realigned bank; improved floodplain access, toe wood for protection and habitat.






















Laurel





Cooks Broo pool; barri Cooks Brook Overview

Beaver Kill Trib



Class B(T)

- 0.95 miles u/s connection
- Q1% is 850 cfs
- 8'x7' box had 456 cfs (10% storm)
- New 19'x8': 1355 cfs

19'x8' conc box embedded;

Cooks Brook facing upstream, 9 months post project: grade controls

Sneak Peek – What's coming In 2024

Mellis, Shea, Roods, Oquaga WWTP, Willo wemoc waterline – Willow Assessment, East Branch Assessment





